


Overview and Update of the Rutgers University-New Brunswick Physical Master Plan

February 2015

"Failure To Plan, is Planning For Failure"

Winston Churchill

The university physical master plan is an opportunity to engage the Rutgers community in envisioning the future campus environment to support the goals of the strategic plan.



University Facilities & Capital Planning

Process

- Strategic Planning Process
- Space Utilization Study
- Outreach
 - Steering Committee
 - MyCampus Survey
 - Adjacency Tool
 - Town Halls
 - Individual & Group Meetings
- Interpretation of the Data
- Prioritization of Issues
- Development of Potential Strategies
- Development of a Plan

Proposed Enhancements and Focus

- Strategic Academic Initiatives
- Campus Connectivity-Transportation
- Housing
- Health, Wellness & Recreation
- Student Life

Proposed Enhancements and Focus

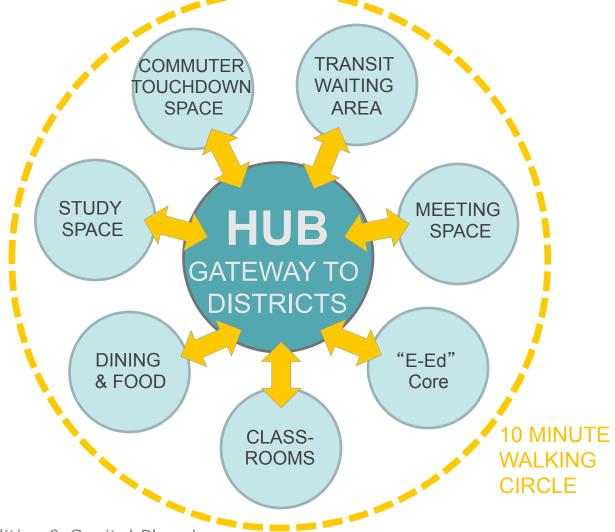
- Strategic Academic Initiatives
- Campus Connectivity-Transportation
- Housing
- Health, Wellness & Recreation
- Student Life

Immersion Learning



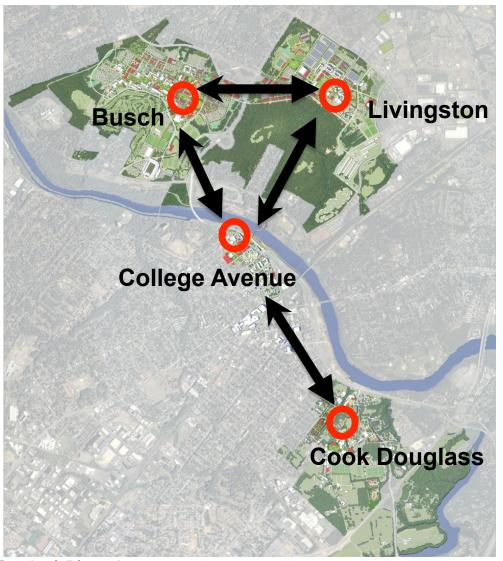
University Facilities & Capital Planning

Center of the Student Experience



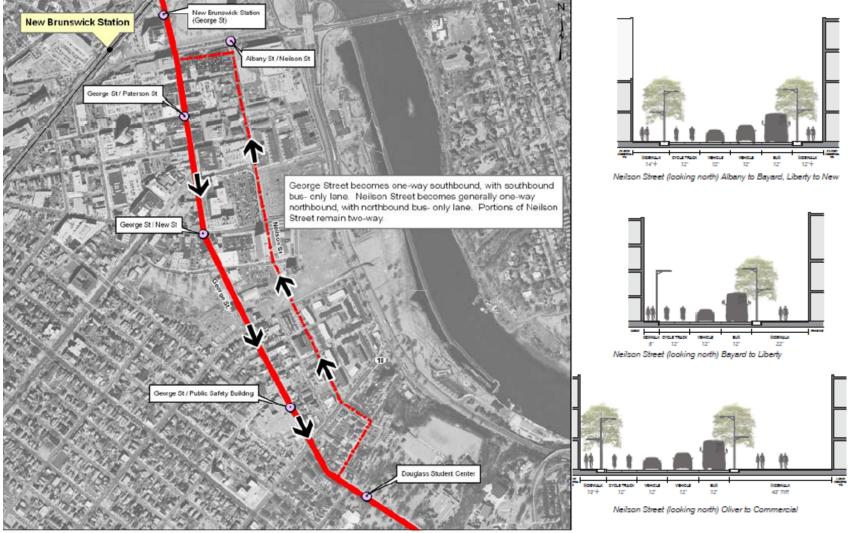
Connections

and Hubs



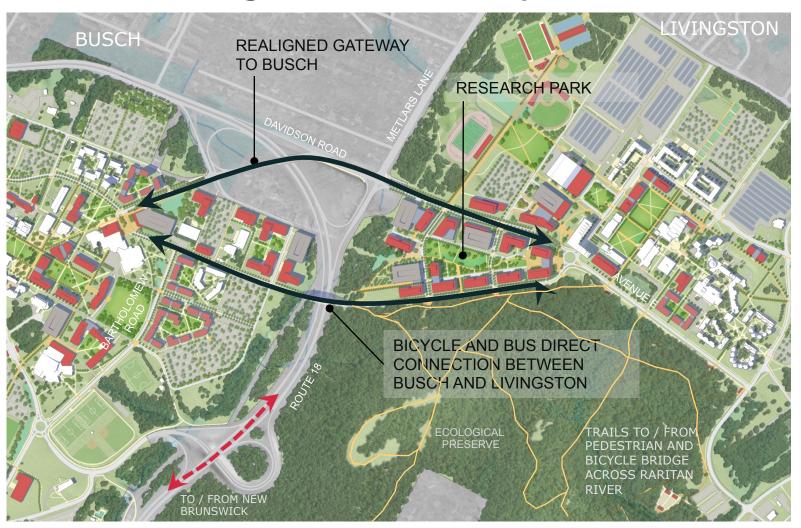


Dedicated Bus Lanes in New Brunswick

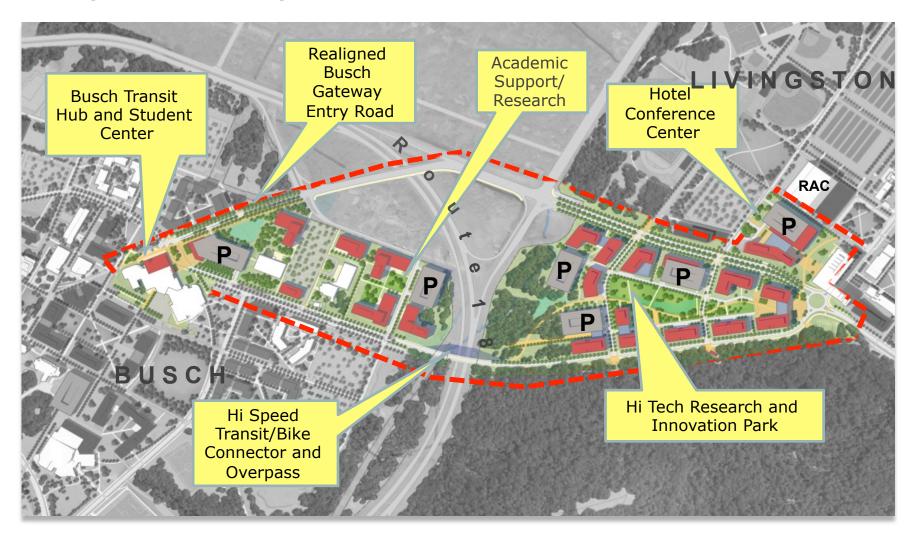


University Facilities & Capital Planning

Busch/Livingston Gateway



Proposed Improvements



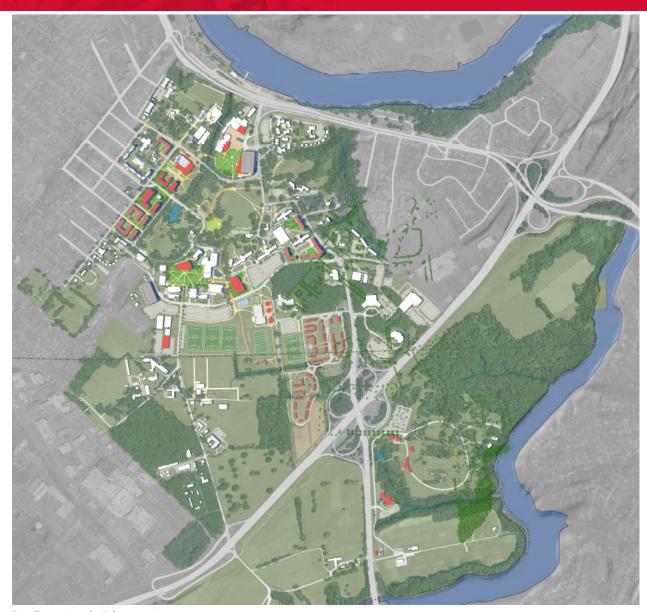
Busch-Livingston Research District



Proposed Enhancements and Focus

- Strategic Academic Initiatives
- Campus Connectivity-Transportation
- Housing
- Health, Wellness & Recreation
- Student Life

Cook Douglass



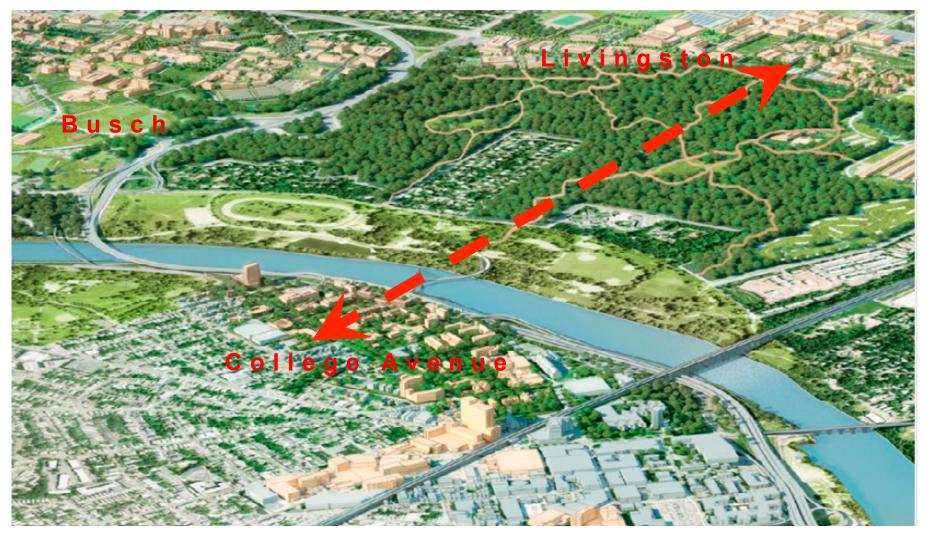
Housing Village



Proposed Enhancements and Focus

- Strategic Academic Initiatives
- Campus Connectivity-Transportation
- Housing
- Health, Wellness & Recreation
- Student Life

Connecting the Campuses

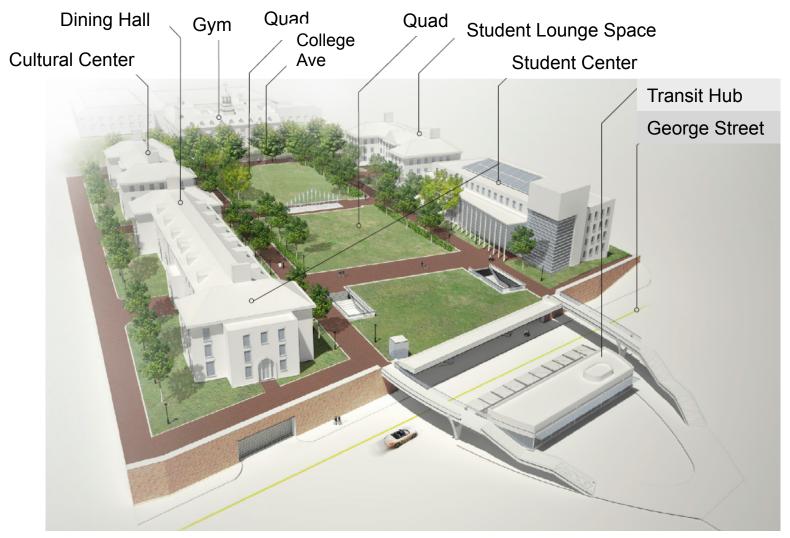


The Heart of the Campus

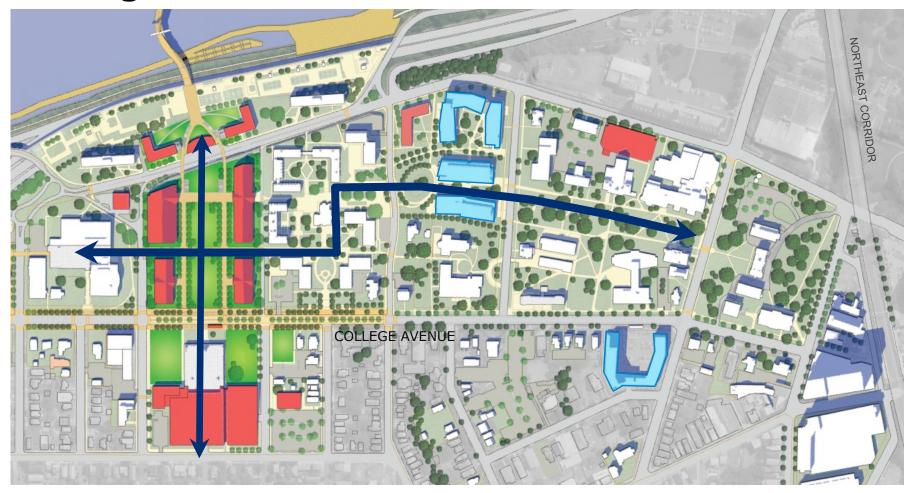


University Facilities & Capital Planning

The Heart of the Campus



College Avenue Pedestrian Axis



College Avenue Streetscape Improvements



University Facilities & Capital Planning

College Avenue Transit Hub - George Street



College Avenue/Livingston Core Development



Trans-Raritan Connection



Pedestrian Bridges









College Avenue Aerial



Getting a Jump Start

- Creation of a Student Services Building
- Expanded Housing Improvement Program
- Expanded Private Public Partnerships
- Stakeholder Engagement on Transportation Issues
- Active Ongoing Assessment of All Properties